

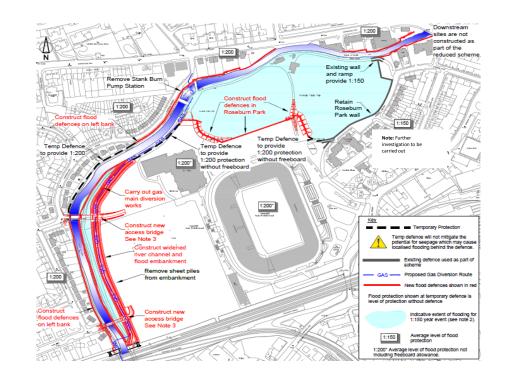
# Water of Leith Flood Prevention Scheme Phase 2

Stakeholder Engagement Meeting 13<sup>th</sup> May 2014



# Agenda

- Project Update
  - Previous actions
  - Current key issues
  - Feedback from resident consultations
  - Programme
- Group Discussion
- Way Forward



## **Previous Actions**

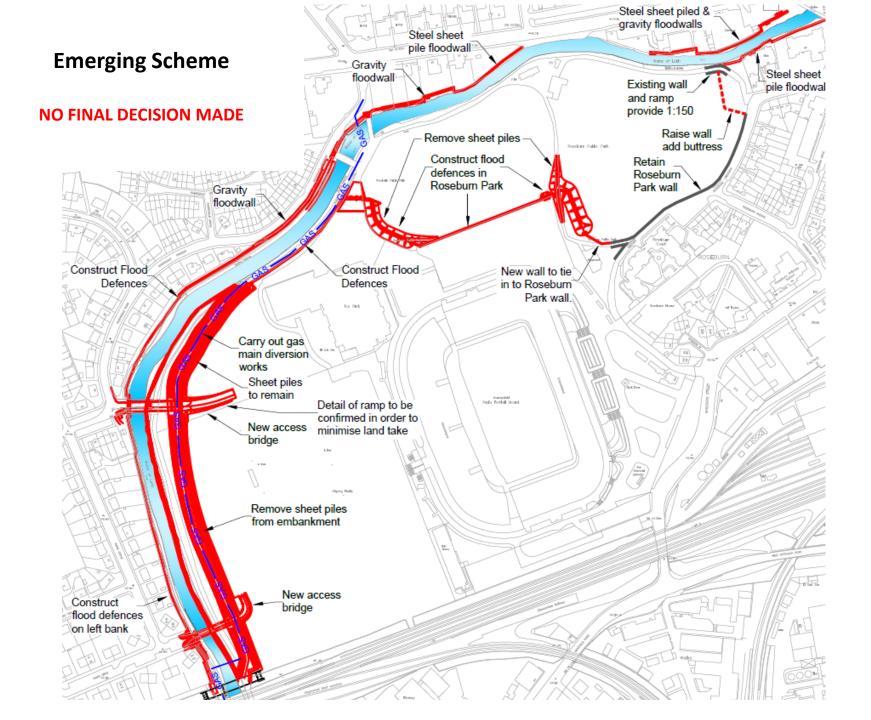
No	Action	Status
1	Explore Options for playground relocation	On-Going
2	Finalise proposals for design adjacent to playground	Complete
3	Safe routes through park	On-Going
4	Stakeholder Constraints	On-Going

# Key Issues

Issue	Description
Pansy Walk	Flood Gate to be reinstated
Construction Impact	<ul> <li>Good level of engagement in the period with those directly affected by the Works</li> </ul>
Options Analysis	<ul> <li>Report being compiled but no decisions yet taken</li> </ul>
Funding	<ul> <li>Funding application from SG turned down. Outcome of options analysis will dictate funding requirement</li> </ul>
Planning	Outcome of options analysis will dictate planning application requirements

# **Proposals Update**

Action	Current Proposal
Omit Stank Burn Pump Station	Omit from the Scheme
Temporary Defences at Ice Rink & Riversdale	<u>Analysis not yet complete</u>
Retain Existing Roseburn Park Wall	<ul> <li>Utilise existing wall</li> <li>Height of wall at north east corner will be raised and parts of wall strengthened</li> <li>New wall to be constructed between bund and existing wall based on playground relocating</li> </ul>
Omit sheet piles from under embankments	<ul> <li>Proceed with proposal – <u>Awaiting SRU feedback</u></li> </ul>
Wall behind Baird Grove	Move wall closer to property boundary
Gravity wall from Pansy Walk	<ul> <li>Change to sheet pile wall to minimise impact on property</li> </ul>
Stockbridge to A8	Proceed with do minimum proposal





# **Target Dates**

## Spring 2014

**Project Definition** 

**Public Consultation Meeting** 

### **Summer 2014**

Planning Application

Publish OJEU

**Funding Decision** 

## End 2014

**Planning Permission** 

**Prequalification complete** 



**Note:** All timescales are indicative and will depend on a range of factors including no delays through planning



# Thank You

### Damside (Full Scheme)

Flood wall at Damside weir Footbridge at Damside requires to be lifted Flood wall in area around Well Court

RESIDEN

### **Mitigation**

Provide flood-guard to property thresholds at Well Court



RESIDENTIA

0

PETIES PROTECTE

COMMERCIAL

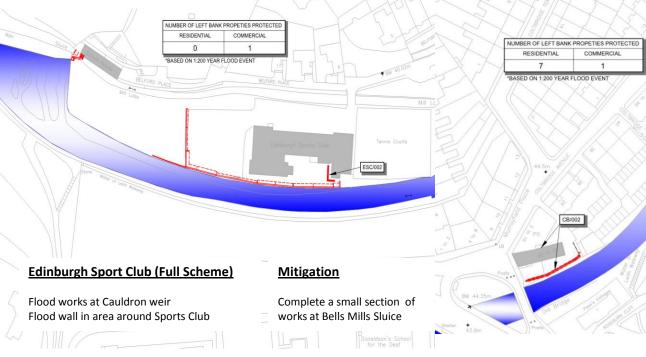
### **Belford Bridge (Full Scheme)**

Flood wall from Belford Bridge Footbridge at Belford requires to be lifted

### **Mitigation**

Provide flood-guard to the plant room of the hotel

# **For Information**



#### Coltbridge(Full Scheme)

Flood wall downstream from Coltbridge Flood wall from Coltbridge Millside to Coltbridge Avenue

### **Mitigation**

Provide flood-guard to property thresholds where feasible to do so